LIST OF UTILITIES

830 ROUTE 37 WEST TOMS RIVER, NJ 08755 732–286–2971 CONECTIV (FORMERLY ATLANTIC ELECTRIC) REAL ESTATE DEPARTMENT 457 US HWY 9 WEST CREEK, NJ 08092 609–296–9114

BARNEGAT WATER & SEWER UTILITY 900 WEST BAY AVE BARNEGAT, NJ 08005 609–698–0080

SOUTH JERSEY GAS 1 SOUTH JERSEY PLAZA FOLSOM, NJ 08037

GPU ENERGEY (FORMERLY JCP&L CO) P.O. BOX 16001 REAL ESTATE DEPT) READING, PA 19640–0001 610–921–6201

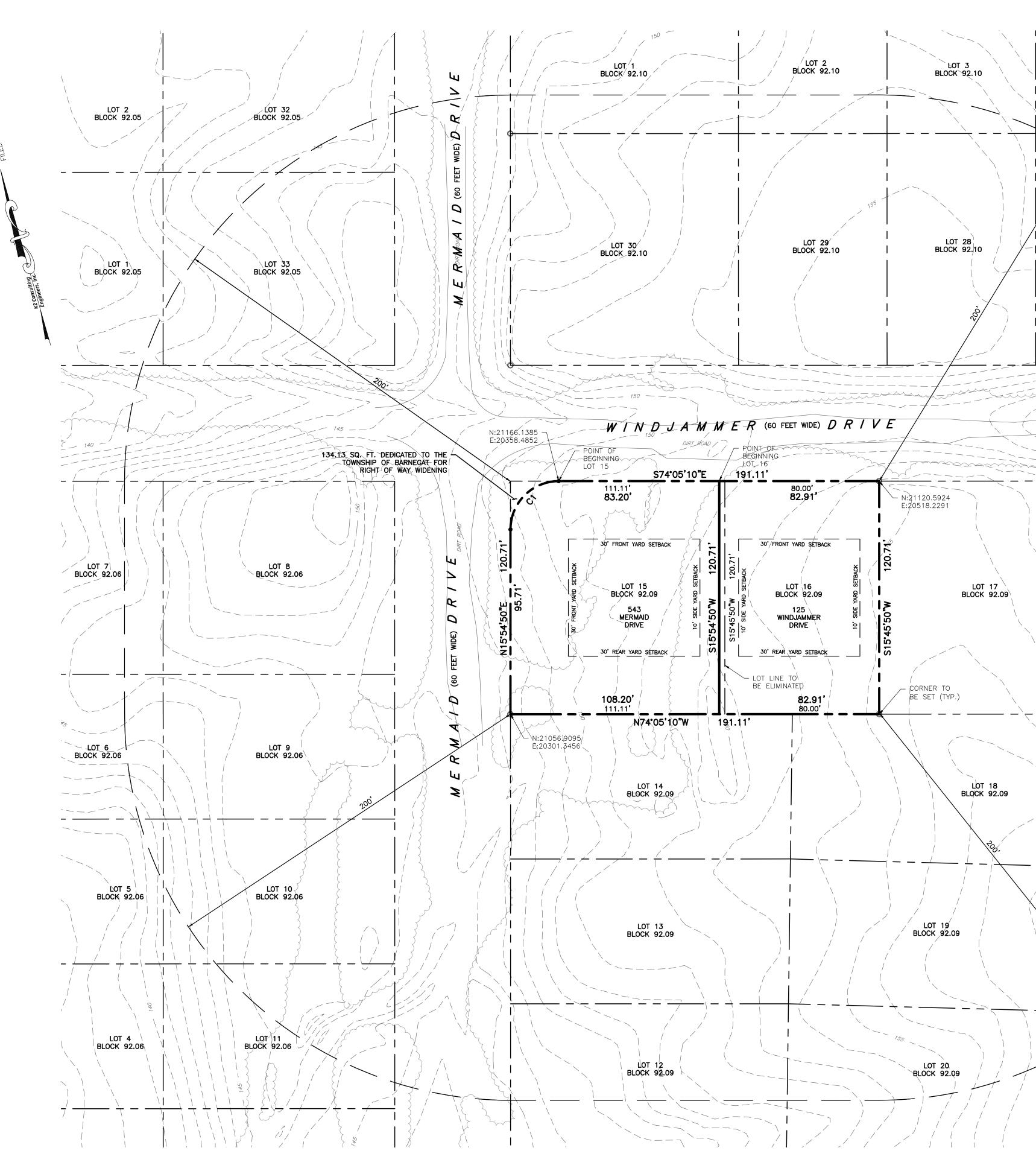
VERIZON 54 BROAD ST, ROOM 305 NEWARK, NJ 07101

NJ NATURAL GAS CO 1415 WYCKOFF ROAD P.O. BOX 1464 WALL, NJ 0779 732–938–1096

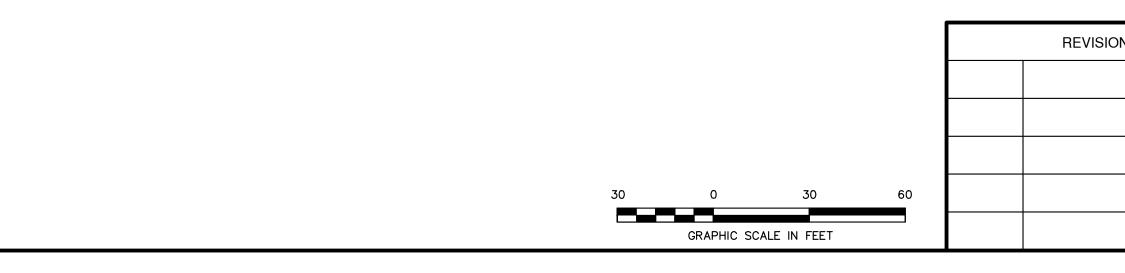
OCEAN COUNTY UTILITY AUTHORITY 501 HICKORY LANE, P.O. BOX P BAYVILLE, NJ 08721 732–269–4500

TOWNSHIP OF OCEAN DEPT OF UTILITIES 50 RAILROAD AVE WARETOWN, NJ 08758 609–693–3668

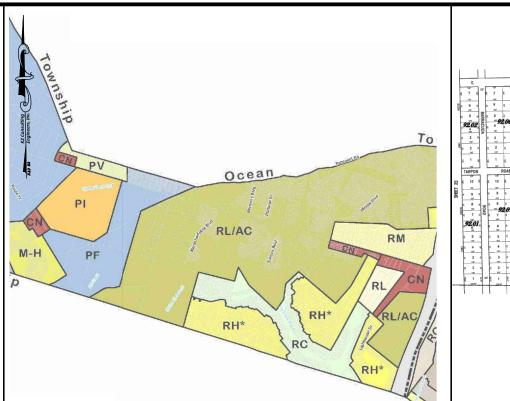
			OWNER & ADDRESS RE	EPORT – L	OTS 1	5 & 16 IN BLOCK 92.09 -	BARNEGAT TOWNSHIP CE	RTIFIED 2	00 FO	OT LIST	
BLOCK	<u>LOT</u>	PROPERTY OWNER	PROPERTY LOCATION	BLOCK	LOT	PROPERTY OWNER	PROPERTY LOCATION	BLOCK	<u>LOT</u>	PROPERTY OWNER	PROPERTY LOCATION
92.05	1	WALTERS DEVELOPMENT CO LLC 500 BARNEGAT BLVD N #100 BARNEGAT, NJ 08005	235 BARRACUDA ROAD	92.06	11	WALTERS DEVELOPMENT CO LLC 500 BARNEGAT BLVD N #100 BARNEGAT, NJ 08005	536 MERMAID DRIVE	92.10	1	NARDI, THOMAS F & WENDY C 842 BERKELEY AVE TRENTON, NJ 08610	29 JOLLY ROGER DRIVE
92.05	32	WALTERS DEVELOPMENT CO LLC 500 BARNEGAT BLVD N #100 BARNEGAT, NJ 08005	546 MERMAID DRIVE	92.09	12	WALTERS DEVELOPMENT CO LLC 500 BARNEGAT BLVD N #100 BARNEGAT, NJ 08005	537 MERMAID DRIVE	92.10	2	NARDI, THOMAS F & WENDY C 842 BERKELEY AVE TRENTON, NJ 08610	27 JOLLY ROGER DRIVE
92.05	33	MAJCHER, JOHN 62 VONES LANE RARITAN, NJ 08869	554 MERMAID DRIVE	92.09	13	WALTERS DEVELOPMENT CO LLC 500 BARNEGAT BLVD N #100 BARNEGAT, NJ 08005	539 MERMAID DRIVE	92.10	3	GET PARTNERS LLC 500 BARNEGAT BLVD N #100 BARNEGAT, NJ 08005	25 JOLLY ROGER DRIVE
92.06	5	WALTERS DEVELOPMENT CO LLC 500 BARNEGAT BLVD N #100 BARNEGAT, NJ 08005	229 BARRACUDA ROAD	92.09	14	WALTERS DEVELOPMENT CO LLC 500 BARNEGAT BLVD N #100 BARNEGAT, NJ 08005	541 MERMAID DRIVE	92.10	4	GET PARTNERS LLC 500 BARNEGAT BLVD N #100 BARNEGAT, NJ 08005	23 JOLLY ROGER DRIVE
92.06	6	WALTERS DEVELOPMENT CO LLC 500 BARNEGAT BLVD N #100 BARNEGAT, NJ 08005	231 BARRACUDA ROAD	92.09	17	WALTERS DEVELOPMENT CO LLC 500 BARNEGAT BLVD N #100 BARNEGAT, NJ 08005	123 WINDJAMMER DRIVE	92.10	26	GET PARTNERS LLC 500 BARNEGAT BLVD N #100 BARNEGAT, NJ 08005	120 WINDJAMMER DRIVE
92.06	7	WALTERS DEVELOPMENT CO LLC 500 BARNEGAT BLVD N #100 BARNEGAT, NJ 08005	233 BARRACUDA ROAD	92.09	18	WALTERS DEVELOPMENT CO LLC 500 BARNEGAT BLVD N #100 BARNEGAT, NJ 08005	31 WRIGHT ROAD	92.10	27	GET PARTNERS LLC 500 BARNEGAT BLVD N #100 BARNEGAT, NJ 08005	122 WINDJAMMER DRIVE
92.06	8	WALTERS DEVELOPMENT CO LLC 500 BARNEGAT BLVD N #100 BARNEGAT, NJ 08005	542 MERMAID DRIVE	92.09	19	WALTERS DEVELOPMENT CO LLC 500 BARNEGAT BLVD N #100 BARNEGAT, NJ 08005	27 WRIGHT ROAD	92.10	28	GET PARTNERS LLC 500 BARNEGAT BLVD N #100 BARNEGAT, NJ 08005	124 WINDJAMMER DRIVE
92.06	9	WALTERS DEVELOPMENT CO LLC 500 BARNEGAT BLVD N #100 BARNEGAT, NJ 08005	540 MERMAID DRIVE	92.09	20	WALTERS DEVELOPMENT CO LLC 500 BARNEGAT BLVD N #100 BARNEGAT, NJ 08005	25 WRIGHT ROAD	92.10	29	GET PARTNERS LLC 500 BARNEGAT BLVD N #100 BARNEGAT, NJ 08005	126 WINDJAMMER DRIVE
92.06	10	WALTERS DEVELOPMENT CO LLC 500 BARNEGAT BLVD N #100 BARNEGAT, NJ 08005	538 MERMAID DRIVE	92.10	1	NARDI, THOMAS F & WENDY C 842 BERKELEY AVE TRENTON, NJ 08610	29 JOLLY ROGER DRIVE	92.10	30	GET PARTNERS LLC 500 BARNEGAT BLVD N #100 BARNEGAT, NJ 08005	128 WINDJAMMER DRIVE



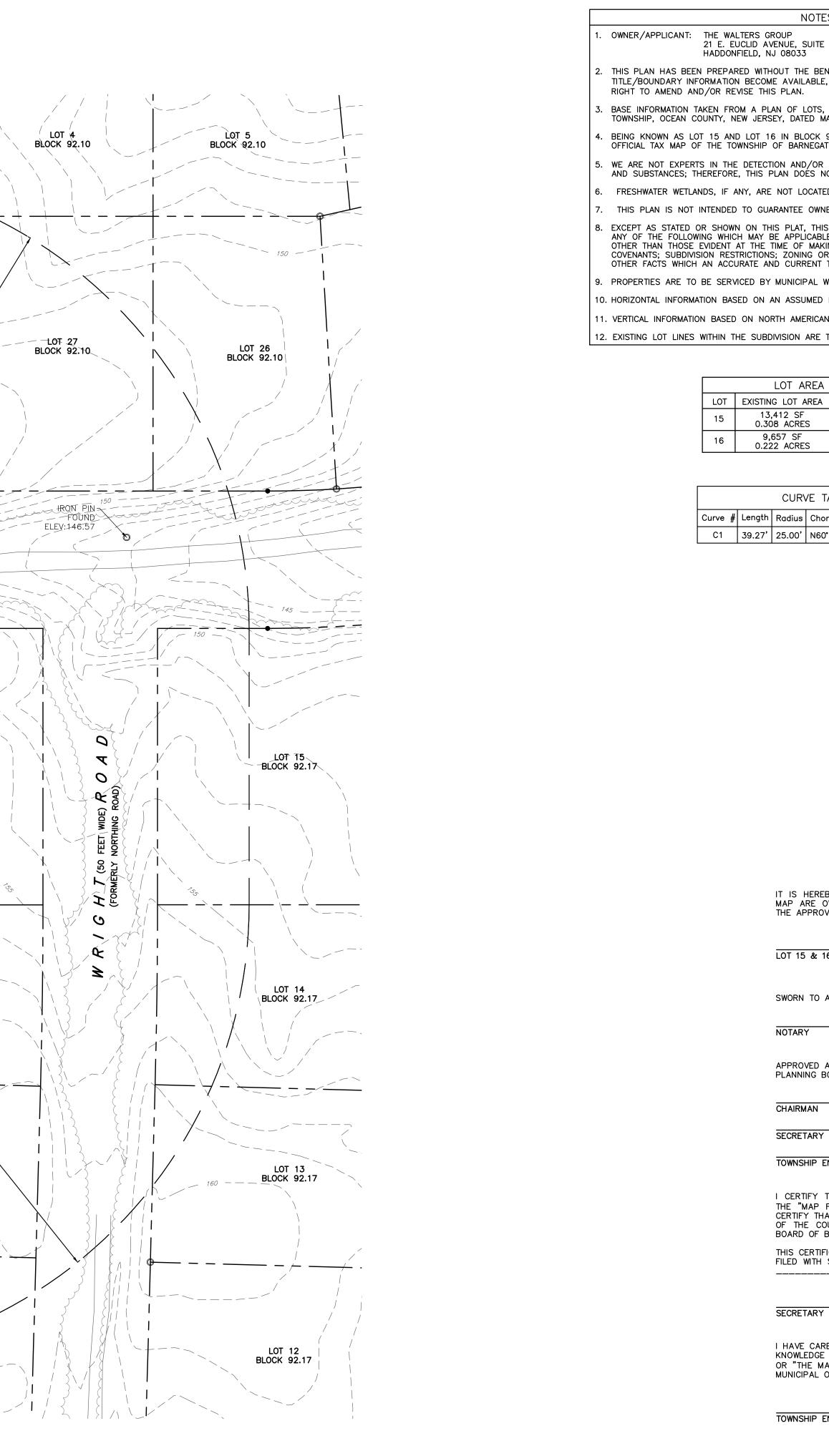
LEGEND	
	EXISTING PROPERTY BOUNDARY
	EXISTING ADJACENT LOT LINE
	PROPOSED LOT LINE
	SETBACK LINE
15	LOT NUMBER PER TAX MAP
92.09	BLOCK NUMBER PER TAX MAP
0	CORNER TO BE SET



	ZONING SC			
ZONING DISTRICT: "RH" DIS		HEDULE		
CATEGORY	REQUIRED	LOT 15	LOT 16	
MINIMUM LOT AREA MINIMUM LOT WIDTH MINIMUM LOT FRONTAGE MINIMUM LOT DEPTH	75 FT. 2/3 OF LOT WIDTH	120.711 FT.	82.91 FT. 82.91 FT.	
PRINCIPAL BUILDING				
MINIMUM FRONT YARD MINIMUM REAR YARD MINIMUM SIDE YARD MINIMUM SIDE YARD (TOTAL	30 FT. 10 FT.	30 FT. 30 FT. 10 FT. 20 FT.	30 FT.	
ACCESSORY BUILDING				
MINIMUM REAR YARD MINIMUM SIDE YARD		5 FT. 5 FT.	5 FT. 5 FT.	
MAXIMUM BUILDING HEIGHT MAXIMUM BUILDING COVER	35 FEET/2.5 STORIES 30 %	35 FEET/2.5 STORIES 30 %	35 FEET/2.5 STORIES 30 %	
* VARIANCE REQUIRED				



BARNEGAT TOWNSHIP ZONING MAP NOT TO SCALE



ISIONS	DATE: <i>12/09/2019</i>	I HEREBY CERTIFY TO THE BEST OF MY KNOWLEDGE AND BELIEF THIS MAP AND LAND SURVEY DATED DECEMBER 9, 2019 MEETS THE MINIMUM SURVEY DETAIL		MINOF
	DRAWN BY: TLM	REQUIREMENTS, WITH THE OUTBOUND CORNERS MARKED, AS PROMULGATED BY THE STATE BOARD OF PROFESSIONAL ENGINEERS AND LAND SURVEYORS AND HAS BEEN MADE UNDER MY SUPERVISION, AND COMPLIES WITH THE PROVISIONS	Consulting Engineers, Inc.	
	CHECKED BY: JRG	OF THE "MAP FILING LAW" AND THAT THE OUTBOUND CORNER MARKERS, AS SHOWN, HAVE BEEN FOUND OR SET.	↓ Professional Civil Engineers & Land Surveyors	V
	SCALE: 1"=30'	ULL & HILL	Certificate of Authorization #24GA28187400	LOT 15 AI ON
	JOB NO.: <i>PD19-050</i>	JEFFREYR. GELLENTHIN, P.L.S.	36 Tanner Street, Suite 100 Haddonfield, New Jersey 08033 Phone - 856,310,5202	
	SHEET 1 OF 1	Professional Land Surveyor, NJ License No. GS-36730	Fax - 856.616.2441 www.K2CE.com	00

Image: Second
COUNTY OF OCEAN
TAX MAP SHEET 25 NOT TO SCALE
TES
TE 200 BENEFIT OF A TITLE REPORT. SHOULD ADDITIONAL LE, K2 CONSULTING ENGINEERS, INC. RESERVES THE
S, OCEAN ACRES, SECTION NO. 26, UNION MAY 5, 1972, DULY FILED
K 92.09 ON TAX MAP SHEET 25 AS SHOWN ON THE GAT, OCEAN COUNTY, NEW JERSEY
R IDENTIFICATION OF POTENTIALLY HAZARDOUS SOILS NOT PURPORT TO LOCATE OR REVEAL SAME. NTED BY THIS PLAN.
WNERSHIP. HIS SURVEY DOES NOT PURPORT TO REFLECT BLE TO THE SUBJECT REAL ESTATE: EASEMENTS,
AKING OF THIS SURVEY; RESTRICTIVE OR OTHER LAND USE REGULATIONS, AND ANY T TITLE SEARCH MAY DISCLOSE.
. WATER AND SEWER.
CAN VERTICAL DATUM OF 1988 (NAVD 88). E TO BE ELIMINATED WITH THE FILING OF THIS PLAN.
A TABLE
A PROPOSED LOT AREA 12,926 SF 0.296 ACRES
10,008 SF 0.230 ACRES
TABLE
hord Direction Chord Length 60°54'50"E 35.36'
REBY CERTIFIED THAT THE LANDS SUBDIVIDED BY THIS OWNED BY TITLE OF RECORD AND THAT CONSENT TO ROVAL OF SAID MAP IS GIVEN.
16 – WATERS DEVELOPMENT CO LLC DATE 500 BARNEGAT BLVD N #100
BARNEGAT, NJ 08005 D AND SUBSCRIBED BEFORE ME.
DATE
) AS A MINOR SUBDIVISION BY THE BARNEGAT TOWNSHIP BOARD.
DATE
ENGINEER DATE
THAT THIS MAP COMPLIES WITH THE PROVISIONS OF
P FILING LAW" P.L. 2011, CHAPTER 217, AND FURTHER THAT IT HAS BEEN APPROVED FOR FILING IN THE OFFICE COUNTY CLERK OF OCEAN COUNTY BY THE PLANNING BARNEGAT TOWNSHIP.
TIFICATION SHALL EXPIRE IF THIS MAP IS NOT PROPERLY H SAID COUNTY CLERK ON OR BEFORE DAY OF
Y DATE
AREFULLY EXAMINED THIS MAP AND TO THE BEST OF MY
GE AND BELIEF FIND IT CONFORMS WITH THE PROVISIONS MAP FILING LAW", RESOLUTION OF APPROVAL AND THE ORDINANCES AND REQUIREMENTS APPLICABLE THERETO.
ENGINEER DATE
R SUBDIVISION PLAN
WALTERS HOMES
AND LOT 16 IN BLOCK 92.09 N TAX MAP SHEET 25
SITUATE IN THE TOWNSHIP OF BARNEGAT DCEAN COUNTY, NEW JERSEY