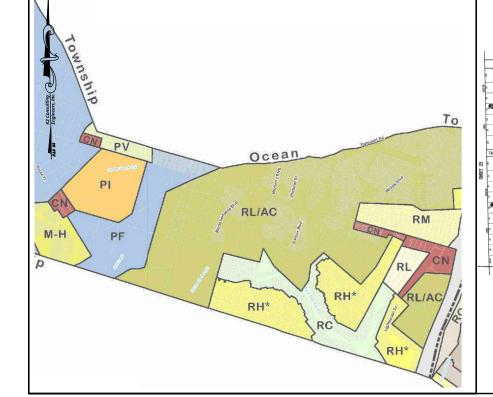
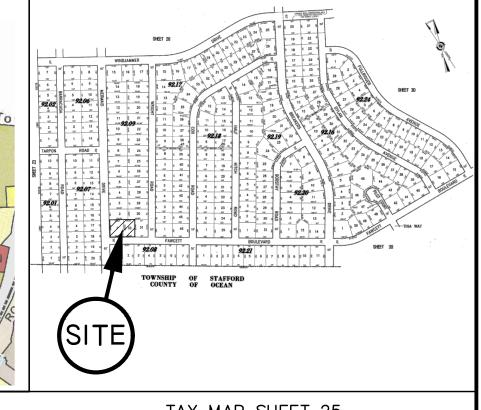
LIST OF UTILITIES				OWNER & ADDRESS RE	PORT — LC	TS 1	& 32 IN BLOCK 92.09 - BA	RNEGAT TOWNSHIP CER	RTIFIED 200) F00T	LIST
COMCAST	BLOCK	<u>LOT</u>	PROPERTY OWNER	PROPERTY LOCATION	<u>BLOCK</u>	<u>LOT</u>	PROPERTY OWNER	PROPERTY LOCATION	BLOCK	<u>LOT</u>	PROPER
330 ROUTE 37 WEST FOMS RIVER, NJ 08755 732—286—2971	92.07	1	WALTERS DEVELOPMENT CO LLC 500 BARNEGAT BLVD N #100 BARNEGAT, NJ 08005	201 BARRACUDA ROAD	92.07	18	VERONA, JOHN 5 FOX RD MONTVILLE, NJ 07045	514 MERMAID DRIVE	92.09	4	GET PA 500 BA BARNE
CONECTIV (FORMERLY ATLANTIC ELECTRIC) REAL ESTATE DEPARTMENT 1-57 US HWY 9 VEST CREEK, NJ 08092 1-509-296-9114	92.07	2	TROILO, CAMERON C. & JEAN PO BOX 291 YARDLEY, PA 19067	203 BARRACUDA ROAD	92.07	19	VERONA, JOHN 5 FOX RD MONTVILLE, NJ 07045	512 MERMAID DRIVE	92.09	28	WALTER 500 BA BARNEC
BARNEGAT WATER & SEWER UTILITY BOO WEST BAY AVE BARNEGAT, NJ 08005	92.07	3	TROILO, CAMERON C. & JEAN PO BOX 291 YARDLEY, PA 19067	205 BARRACUDA ROAD	92.07	20	VERONA, JOHN 5 FOX RD MONTVILLE, NJ 07045	510 MERMAID DRIVE	92.09	29	WALTER 500 BARNE
609-698-0080 SOUTH JERSEY GAS	92.07	4	KELLER, STEPHEN J 1309 WEST BAY AVE BARNEGAT, NJ 08005	207 BARRACUDA ROAD	92.08	1	JONAS, DOUGLAS 88 OLD LOWER SHORE RD BARNEGAT, NJ 08005	101 FAWCETT BLVD	92.09	30	WALTER 500 BA BARNEC
SOUTH JERSEY PLAZA FOLSOM, NJ 08037 GPU ENERGEY (FORMERLY JCP&L CO)	92.07	5	GET PARTNERS LLC 500 BARNEGAT BLVD N #100 BARNEGAT, NJ 08005	209 BARRACUDA ROAD	92.08	2	HALL, LYNETTE P 9447 NW 49TH PL #10A SUNRISE, FL 33351	99 FAWCETT BLVD	92.09	31	WALTER 500 BA BARNEO
P.O. BOX 16001 REAL ESTATE DEPT) READING, PA 19640-0001 610-921-6201	92.07	6	GET PARTNERS LLC 500 BARNEGAT BLVD N #100 BARNEGAT, NJ 08005	211 BARRACUDA ROAD	92.08	3	WALTERS DEVELOPMENT CO LLC 500 BARNEGAT BLVD N #100 BARNEGAT, NJ 08005	97 FAWCETT BLVD	92.17	1	WALTER 500 BA BARNEG
ZERIZON 64 BROAD ST, ROOM 305 IEWARK, NJ 07101	92.07	14	GET PARTNERS LLC 500 BARNEGAT BLVD N #100 BARNEGAT, NJ 08005	22 MERMAID DRIVE	92.08	4	WALTERS DEVELOPMENT CO LLC 500 BARNEGAT BLVD N #100 BARNEGAT, NJ 08005	95 FAWCETT BLVD	92.17	2	WALTER 500 BA BARNEG
NJ NATURAL GAS CO 415 WYCKOFF ROAD P.O. BOX 1464 VALL, NJ 0779	92.07	15	WALTERS DEVELOPMENT CO LLC 500 BARNEGAT BLVD N #100 BARNEGAT, NJ 08005	250 MERMAID DRIVE	92.08	5	WALTERS DEVELOPMENT CO LLC 500 BARNEGAT BLVD N #100 BARNEGAT, NJ 08005	93 FAWCETT BLVD	92.17	3	WALTER 500 BA BARNEG
732-938-1096 DCEAN COUNTY UTILITY AUTHORITY 501 HICKORY LANE, P.O. BOX P	92.07	16	VERONA, JOHN 5 FOX RD MONTVILLE, NJ 07045	518 MERMAID DRIVE	92.09	2	GET PARTNERS LLC 500 BARNEGAT BLVD N #100 BARNEGAT, NJ 08005	517 MERMAID DRIVE	92.17	4	WALTER 500 BA BARNEG
BAYVILLE, NJ 08721 732–269–4500 FOWNSHIP OF OCEAN DEPT OF UTILITIES	92.07	17	VERONA, JOHN 5 FOX RD MONTVILLE, NJ 07045	516 MERMAID DRIVE	92.09	3	GET PARTNERS LLC 500 BARNEGAT BLVD N #100 BARNEGAT, NJ 08005	519 MERMAID DRIVE			

ZONING SCHEDULE ZONING DISTRICT: "RH" DISTRICT					
CATEGORY	REQUIRED	LOT 1	LOT 32		
MINIMUM LOT AREA MINIMUM LOT WIDTH MINIMUM LOT FRONTAGE MINIMUM LOT DEPTH	75 FT. 2/3 OF LOT WIDTH	95.31 FT.	80.81 FT. 80.81 FT.		
PRINCIPAL BUILDING					
MINIMUM FRONT YARD MINIMUM REAR YARD MINIMUM SIDE YARD MINIMUM SIDE YARD (TOTAL	30 FT. 10 FT.	30 FT. 30 FT. 10 FT. 20 FT.	30 FT. 30 FT. 10 FT. 20 FT.		
ACCESSORY BUILDING					
MINIMUM REAR YARD MINIMUM SIDE YARD		5 FT. 5 FT.	5 FT. 5 FT.		
MAXIMUM BUILDING HEIGHT MAXIMUM BUILDING COVER		35 FEET/2.5 STORIES 30 %	35 FEET/2.5 STORIES		





BARNEGAT TOWNSHIP ZONING MAP NOT TO SCALE

TAX MAP SHEET 25

NOT TO SCALE

		NOTES
1.	OWNER/APPLICANT:	THE WALTERS GROUP 21 E. EUCLID AVENUE, SUITE 20 HADDONFIELD, NJ 08033

- 2. THIS PLAN HAS BEEN PREPARED WITHOUT THE BENEFIT OF A TITLE REPORT. SHOULD ADDITIONAL TITLE/BOUNDARY INFORMATION BECOME AVAILABLE, K2 CONSULTING ENGINEERS, INC. RESERVES THE RIGHT TO AMEND AND/OR REVISE THIS PLAN.
- BASE INFORMATION TAKEN FROM A PLAN OF LOTS, OCEAN ACRES, SECTION NO. 26, UNION
- TOWNSHIP, OCEAN COUNTY, NEW JERSEY, DATED MAY 5, 1972, DULY FILED
- OFFICIAL TAX MAP OF THE TOWNSHIP OF BARNEGAT, OCEAN COUNTY, NEW JERSEY . WE ARE NOT EXPERTS IN THE DETECTION AND/OR IDENTIFICATION OF POTENTIALLY HAZARDOUS SOILS

. BEING KNOWN AS LOT 1 AND LOT 32 IN BLOCK 92.09 ON TAX MAP SHEET 25 AS SHOWN ON THE

- AND SUBSTANCES; THEREFORE, THIS PLAN DOÉS NOT PURPORT TO LOCATE OR REVEAL SAME. FRESHWATER WETLANDS, IF ANY, ARE NOT LOCATED BY THIS PLAN.
- THIS PLAN IS NOT INTENDED TO GUARANTEE OWNERSHIP.
- 8. EXCEPT AS STATED OR SHOWN ON THIS PLAT, THIS SURVEY DOES NOT PURPORT TO REFLECT ANY OF THE FOLLOWING WHICH MAY BE APPLICABLE TO THE SUBJECT REAL ESTATE: EASEMENTS, OTHER THAN THOSE EVIDENT AT THE TIME OF MAKING OF THIS SURVEY; RESTRICTIVE COVENANTS; SUBDIVISION RESTRICTIONS; ZONING OR OTHER LAND USE REGULATIONS, AND ANY OTHER FACTS WHICH AN ACCURATE AND CURRENT TITLE SEARCH MAY DISCLOSE.
- 9. PROPERTIES ARE TO BE SERVICED BY MUNICIPAL WATER AND SEWER.
- 10. HORIZONTAL INFORMATION BASED ON AN ASSUMED DATUM.
- 11. VERTICAL INFORMATION BASED ON NORTH AMERICAN VERTICAL DATUM OF 1988 (NAVD 88).
- 12. EXISTING LOT LINES WITHIN THE SUBDIVISION ARE TO BE ELIMINATED WITH THE FILING OF THIS PLAN.

LOT AREA TABLE				
LOT	EXISTING LOT AREA	PROPOSED LOT AREA		
1	12,504 SF 0.287 ACRES	11,795 SF 0.270 ACRES		
32	9,456 SF 0.217 ACRES	10,032 SF 0.230 ACRES		

CURVE TABLE						
Curve #	Length	Radius	Chord Direction	Chord Length		
C1	10.60'	3,036.94	N73° 59' 10"W	10.60'		
C2	71.71	3,036.94	N73° 12' 35"W	71.71'		
С3	39.27	25.00'	N29° 05' 10"W	35.36'		
C4	4.49'	3,036.94	N74° 04' 25"W	4.49'		
C5	77.81'	3,036.94	N73° 16' 02"W	77.81'		

IT IS HEREBY CERTIFIED THAT THE LANDS SUBDIVIDED BY THIS MAP ARE OWNED BY TITLE OF RECORD AND THAT CONSENT TO THE APPROVAL OF SAID MAP IS GIVEN.

LOT 1 - GET PARTNERS LLC 500 BARNEGAT BLVD N #100 BARNEGAT, NJ 08005 LOT 32 - WATERS DEVELOPMENT CO LLC 500 BARNEGAT BLVD N #100 BARNEGAT, NJ 08005 SWORN TO AND SUBSCRIBED BEFORE ME.

APPROVED AS A MINOR SUBDIVISION BY THE BARNEGAT TOWNSHIP

DATE DATE TOWNSHIP ENGINEER

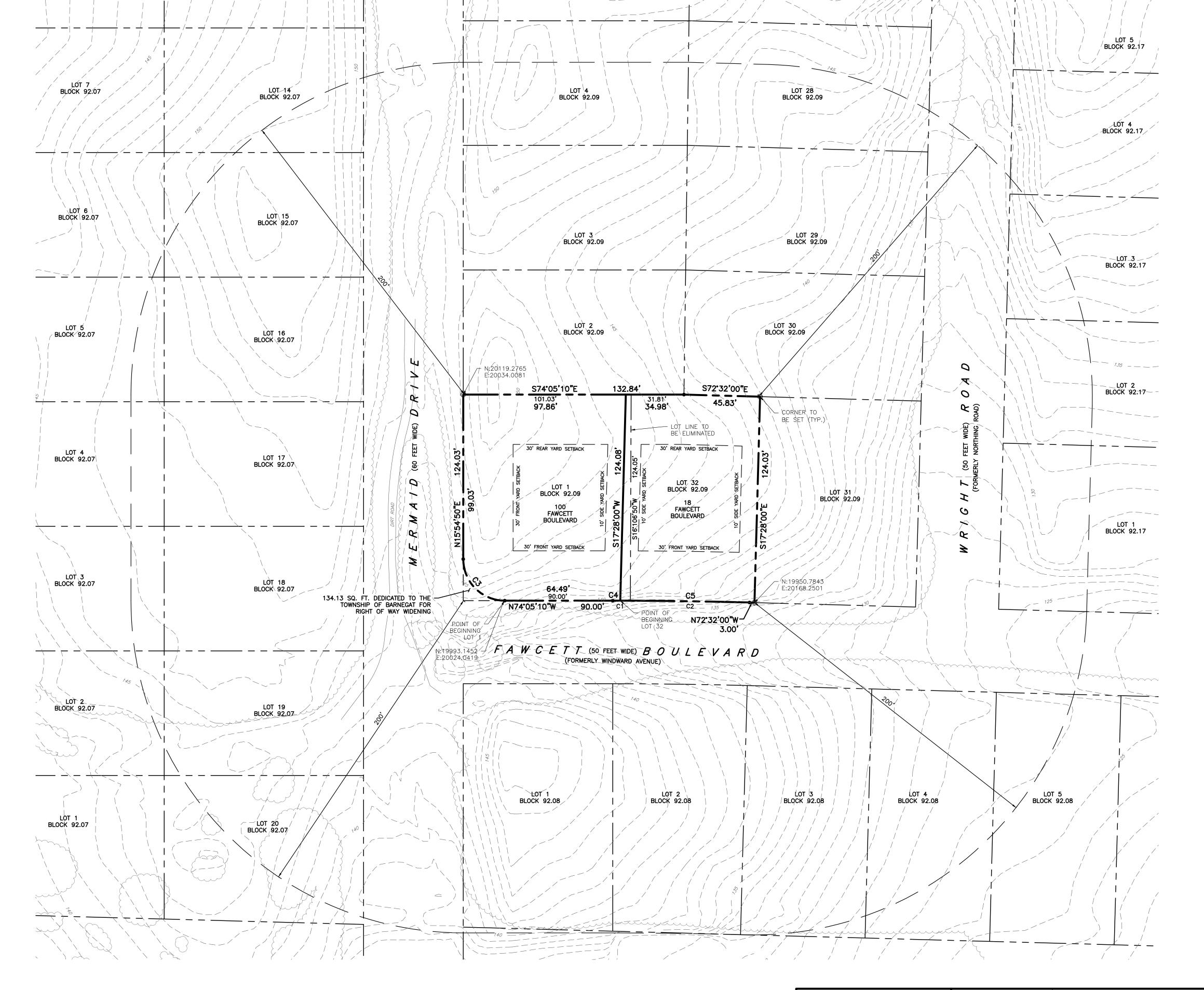
I CERTIFY THAT THIS MAP COMPLIES WITH THE PROVISIONS OF THE "MAP FILING LAW" P.L. 2011, CHAPTER 217, AND FURTHER CERTIFY THAT IT HAS BEEN APPROVED FOR FILING IN THE OFFICE OF THE COUNTY CLERK OF OCEAN COUNTY BY THE PLANNING BOARD OF BARNEGAT TOWNSHIP.

THIS CERTIFICATION SHALL EXPIRE IF THIS MAP IS NOT PROPERLY FILED WITH SAID COUNTY CLERK ON OR BEFORE ____ DAY OF

I HAVE CAREFULLY EXAMINED THIS MAP AND TO THE BEST OF MY KNOWLEDGE AND BELIEF FIND IT CONFORMS WITH THE PROVISIONS OR "THE MAP FILING LAW", RESOLUTION OF APPROVAL AND THE MUNICIPAL ORDINANCES AND REQUIREMENTS APPLICABLE THERETO.

TOWNSHIP ENGINEER

DATE



BLOCK LOT PROPERTY OWNER

4 GET PARTNERS LLC

500 BARNEGAT BLVD N #100

WALTERS DEVELOPMENT CO LLC

92.09 29 WALTERS DEVELOPMENT CO LLC 7 WRIGHT ROAD

92.09 30 WALTERS DEVELOPMENT CO LLC 5 WRIGHT ROAD

WALTERS DEVELOPMENT CO LLC 3 WRIGHT ROAD

WALTERS DEVELOPMENT CO LLC 2 WRIGHT ROAD

WALTERS DEVELOPMENT CO LLC 4 WRIGHT ROAD

WALTERS DEVELOPMENT CO LLC 6 WRIGHT ROAD

WALTERS DEVELOPMENT CO LLC 8 WRIGHT ROAD

500 BARNEGAT BLVD N #100

BARNEGAT, NJ 08005

PROPERTY LOCATION

521 MERMAID DRIVE

9 WRIGHT ROAD

LEGEND EXISTING PROPERTY BOUNDARY _____ _ _ EXISTING ADJACENT LOT LINE PROPOSED LOT LINE ____ ___ SETBACK LINE LOT NUMBER PER TAX MAP 92.09 BLOCK NUMBER PER TAX MAP CORNER TO BE SET

GRAPHIC SCALE IN FEET

REVISIONS CHECKED BY: JOB NO.: *PD19-050* SHEET 1 OF 1

I HEREBY CERTIFY TO THE BEST OF MY KNOWLEDGE AND BELIEF THIS MAP AND LAND SURVEY DATED DECEMBER 9, 2019 MEETS THE MINIMUM SURVEY DETAIL \dashv REQUIREMENTS, WITH THE OUTBOUND CORNERS MARKED, AS PROMULGATED BY \mid THE STATE BOARD OF PROFESSIONAL ENGINEERS AND LAND SURVEYORS AND HAS BEEN MADE UNDER MY SUPERVISION, AND COMPLIES WITH THE PROVISIONS OF THE "MAP FILING LAW" AND THAT THE OUTBOUND CORNER MARKERS, AS SHOWN, HAVE BEEN FOUND OR SET. Professional Land Surveyor, NJ License No. GS-36730

Consulting Engineers, Inc. Professional Civil Engineers & Land Surveyors Certificate of Authorization #24GA28187400 36 Tanner Street, Suite 100

> Haddonfield, New Jersey 08033 Phone - 856.310.5202

> > Fax - 856.616.2441

www.K2CE.com

MINOR SUBDIVISION PLAN **WALTERS HOMES** LOT 1 AND LOT 32 IN BLOCK 92.09

> ON TAX MAP SHEET 25 SITUATE IN THE TOWNSHIP OF BARNEGAT

OCEAN COUNTY, NEW JERSEY